

Imperfect data and hydraulic modelling of urban drainage networks

Carole Delenne, Yassine Belghaddar, Nanée Chahinian

▶ To cite this version:

Carole Delenne, Yassine Belghaddar, Nanée Chahinian. Imperfect data and hydraulic modelling of urban drainage networks. ECSQARU 2023 - 17th European Conference on Symbolic and Quantitative Approaches to Reasoning with Uncertainty. Special session on AI and heterogeneous data, Sep 2023, Arras, France. hal-04403952

HAL Id: hal-04403952 https://inria.hal.science/hal-04403952

Submitted on 26 Jan 2024

HAL is a multi-disciplinary open access archive for the deposit and dissemination of scientific research documents, whether they are published or not. The documents may come from teaching and research institutions in France or abroad, or from public or private research centers. L'archive ouverte pluridisciplinaire **HAL**, est destinée au dépôt et à la diffusion de documents scientifiques de niveau recherche, publiés ou non, émanant des établissements d'enseignement et de recherche français ou étrangers, des laboratoires publics ou privés.









ECSQARU 2023

The 17th European Conference on Symbolic and Quantitative Approaches to Reasoning with Uncertainty

Imperfect data and hydraulic modelling of urban drainage networks

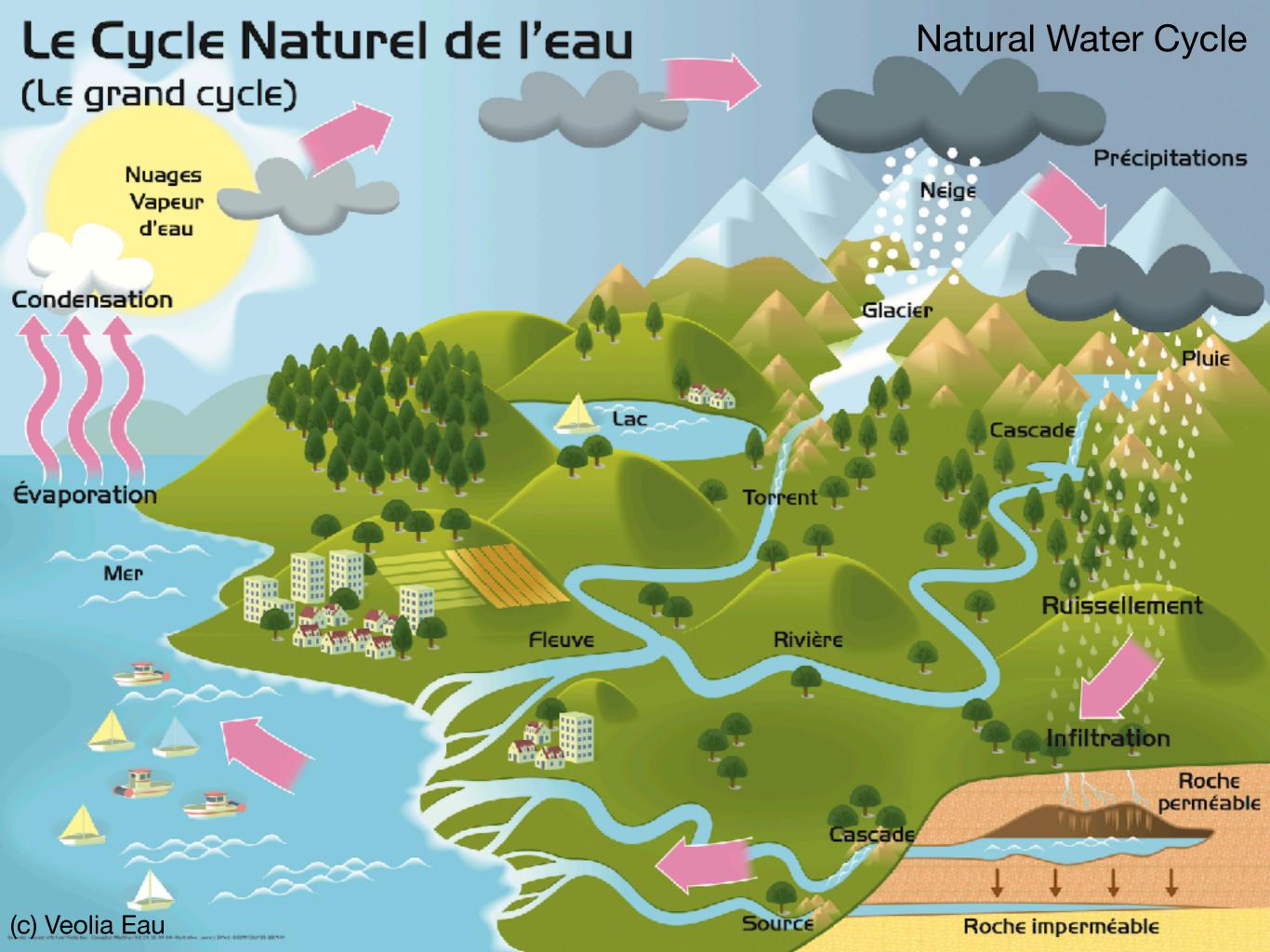
EVERYTHING YOU ALWAYS WANTED TO KNOW ABOUT DRAINAGE WATER NETWORKS BUT WERE AFRAID TO ASK

> Carole Delenne, in collaboration with: Yassine Belghaddar, Nanée Chahinian ... and many others!







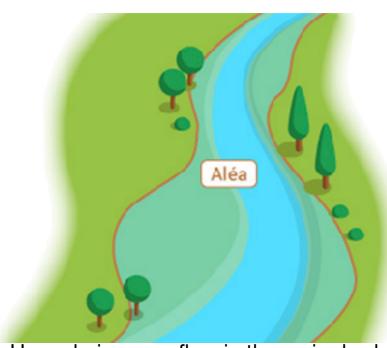


Flood Risk

- ▶ Risk = combination of hazards and issues
- **▶ Floods from 1995 to 2015*:**
 - ▶ 2,3 billion people affected
 - ▶ 157000 victims

*United Nations report "The Human Cost of Weather Related disasters", 2015





Hazard: river overflow in the major bed



Issues:people, economical activities...

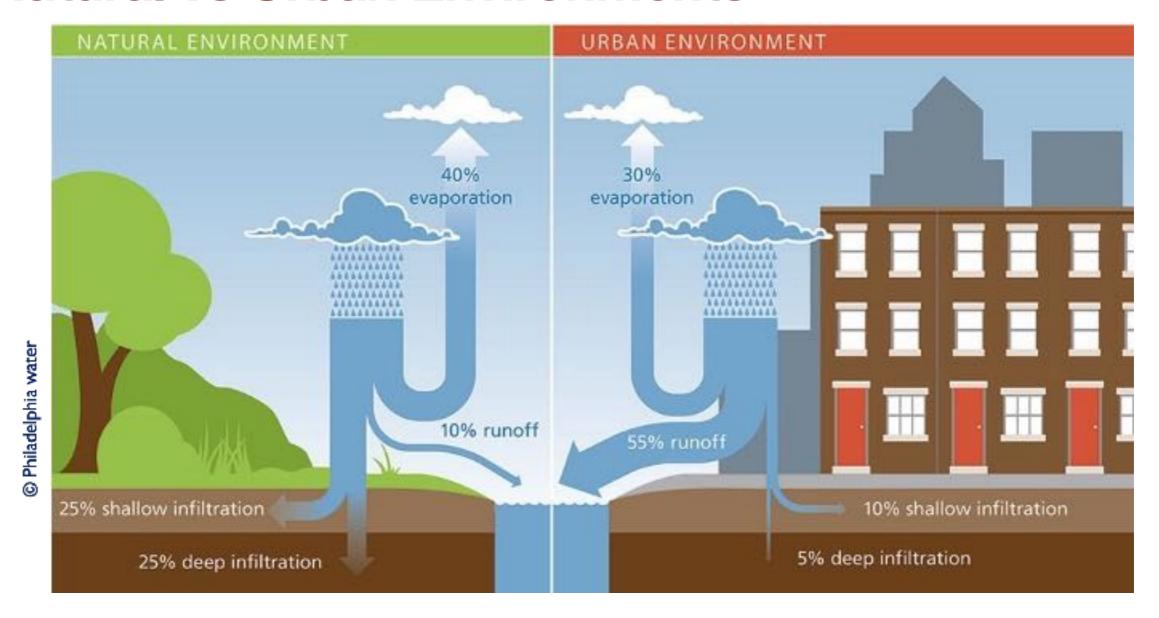


risk: flood of severity depending on the hazard (extent of the flood) and the issue (vulnerability)

Adapted from

"Les inondations : aléa, enjeu, risque" © Agence française pour la biodiversité / Réalisation Matthieu Nivesse (d'après OIEau), 2018

Natural vs Urban Environments



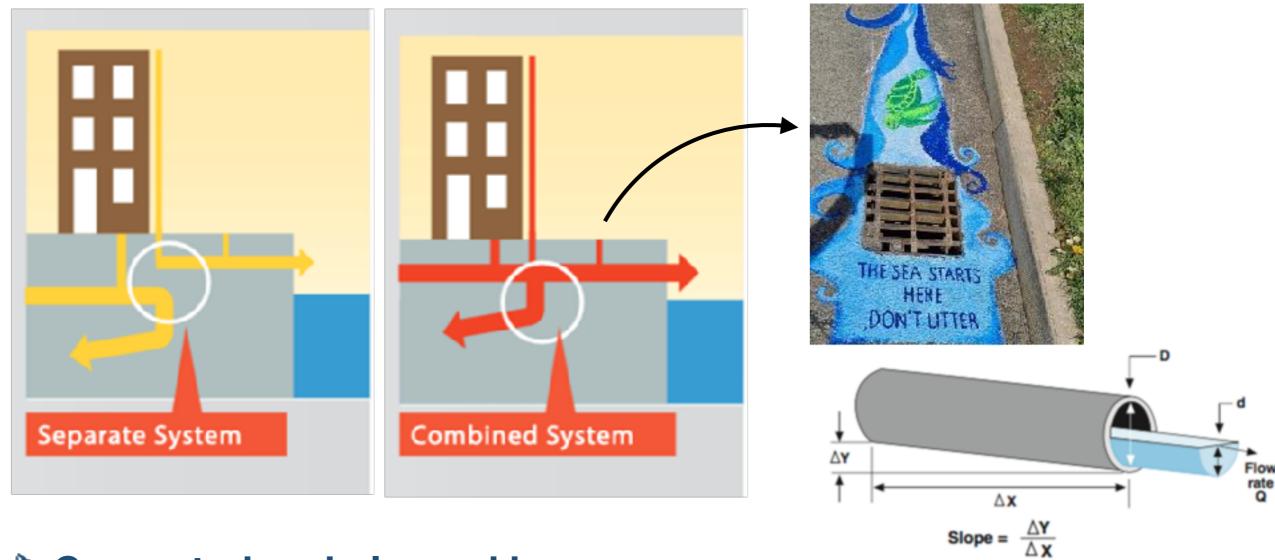
Urban water Networks:

▶ Channels and canalised rivers

Drainage: wastewater / stormwater



Stormwater and wastewater networks



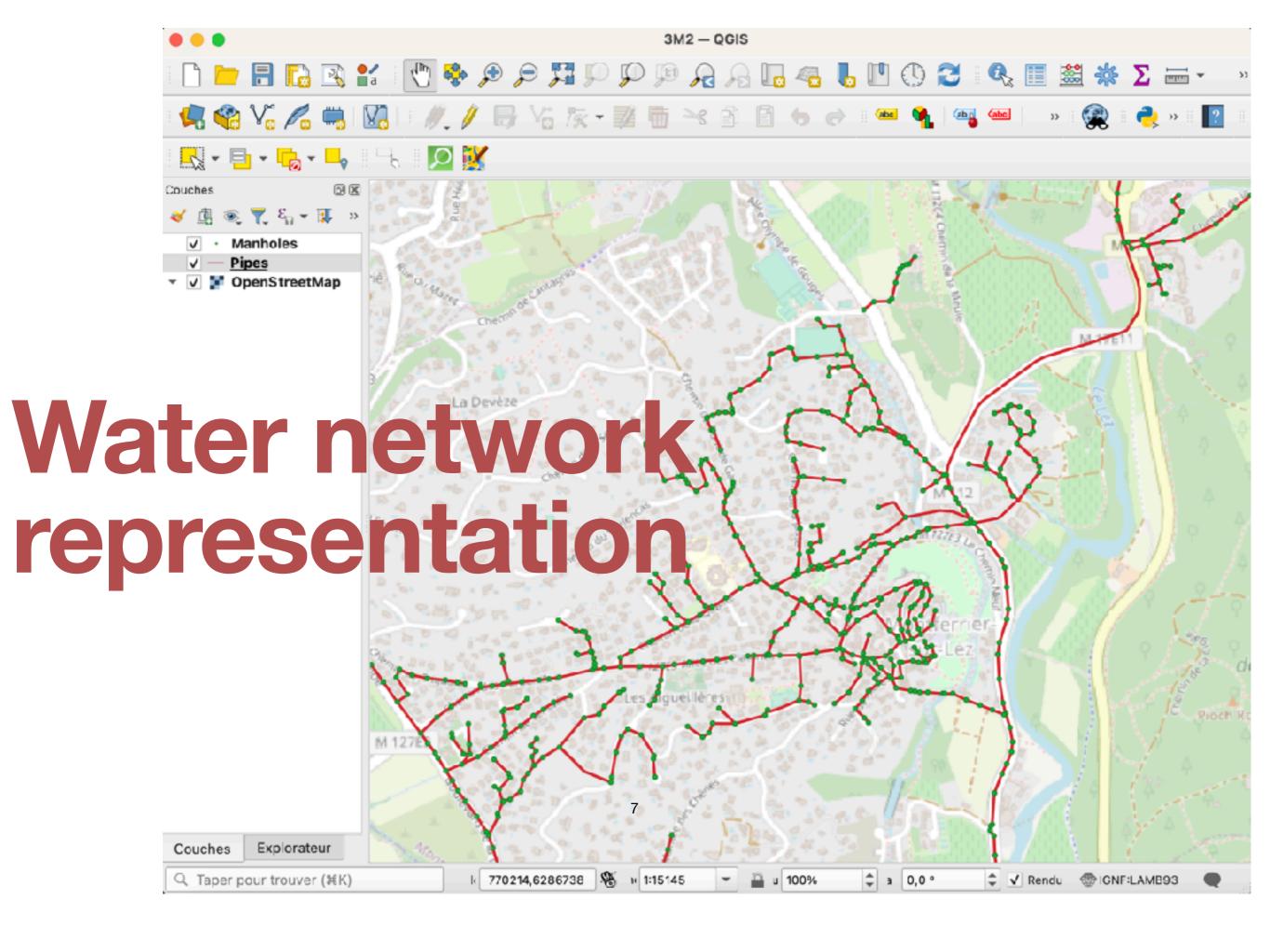
- **▶** Generated and planned by man
- ▶ Follows roads and ditches without loops (branched networks)
- Transport water from built areas to treatment plants or river/sea
- Closed conducts or open channels but mostly free surface flows
 - -> gravity flow (few pumps)

Urban flood modelling

- Drainage networks play a crucial role during urban floods:
 - normally acting as collectors
 - they can overflow downstream when saturated.
- Not taken into account in most urban flood models

whereas:

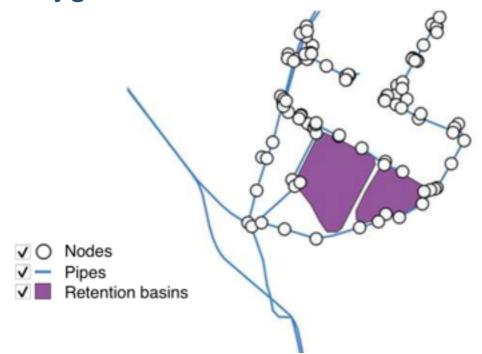
- well established models for free surface flows and
- coupling between free surface and underground network models exists
- ▶ But crucial lack of information about drainage network (even in France)
 - pieces of information: incomplete, imprecise, and even sometimes contradictory



Geographic Information Systems

Drainage networks represented by:

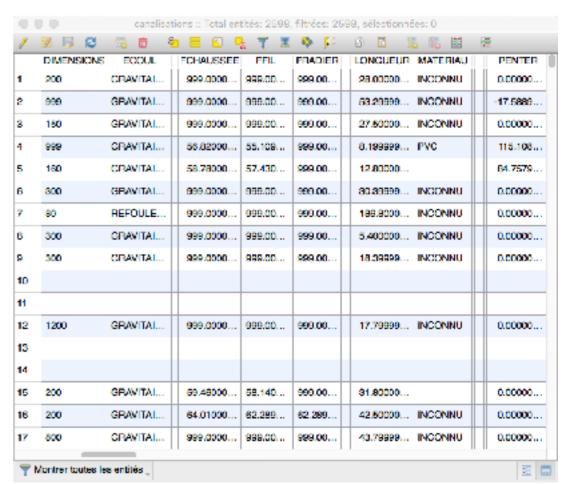
- ▶ Points: network's nodes, *i.e.* manholes, devices...
- ▶ Polylines: network's pipes
- ▶ Polygons: surfaces such as retention basins



Classical format=shapefile .shp

► Composed of 6 files, including: Geometry as set of vertices (shp), Attribute data file (dbf), Geographical projection (prj)...

Associated attributes



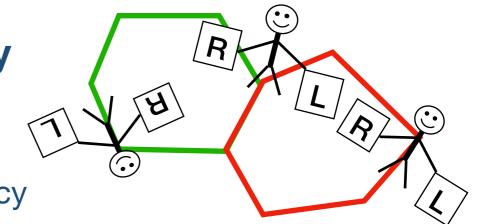
2 main issues:

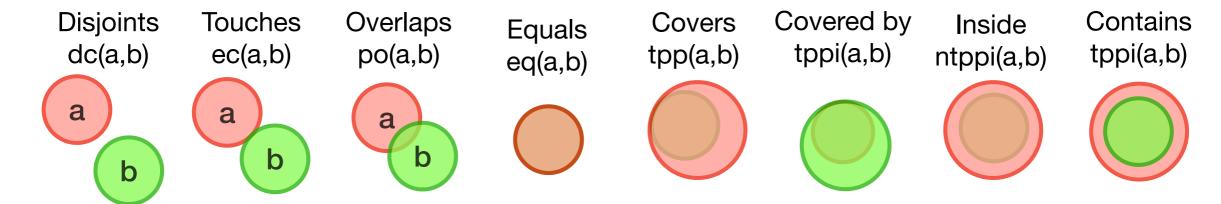
- 1 shapefile = 1 type of geometry only => e.g. no real connection between nodes and pipes
- Attributes: missing, false, contradictory...

Geographic Information Systems

▶ Topology not displayed directly but may be built:

- Lines: "From" and "To" nodes for connectivity
- ▶ Polygons: "Right" and "left" polygons for adjacency





dc: disconnected, ec: externally connected, po: partially overlapping, eq: equals, ntppi: (non) tangential proper part (inverse)

Network topology

- ▶ often not reported in stormwater/sewer open access data sources
- missing data on elevation/slope renders it difficult to infer

Some attempts to address data limitations

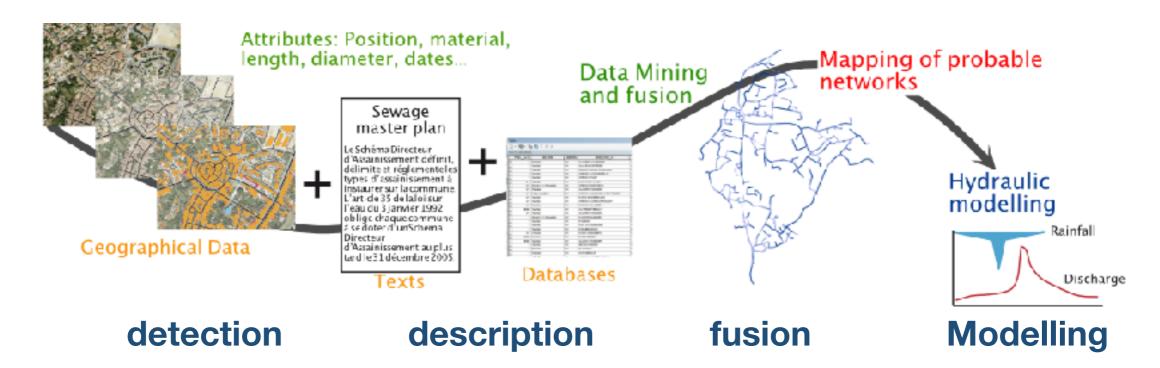
Node and polyline overlays
Duplicate data
Missing attributes and metadata
Approximative geolocalisation
Contradictory data
Multi-format data

. . .



Wastewater network knowledge

- Lack of information prevents from hydraulic modelling
 - ► Algorithms exist to determine the optimal configuration of the network [Walter, 1995; Afshar, 2007; Moeini et Afshar, 2012; Swamee & Sharma, 2013].
 - ▶ But optimal configuration ≠ real network
- ▶ Emergence of a new research theme at HSM through several projects since 2014



Mapping using manhole cover detection

▶ Local project « THUB » (2014 N. Chahinian)

Acquisition of 5cm resolution images of Gigean and Prades-Le-Lez

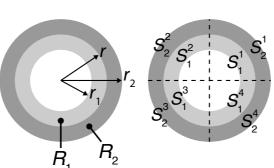
Method

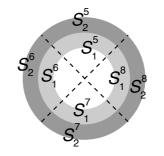
pre-treatment: road detection, vegetation and shadow filter

▶ Manhole cover detection: circular filter based on the radiometric difference between object and its environment (Bhattacharrya coefficient [Niigaki2012])









▶ Meeting with ICAR team (LIRMM):

▶ Comparison with a learning-based method (SVM) developed for grave detection (Pasquet et al., 2015 JURSE)




Cart'Eaux project

Chercheur d'avenir 2015 (HSM, LIRMM + LISAH and TETIS)

Difficulties of manhole cover detection

small objects, slightly contrasted, confusions



Deep Learning

- Learning database:
 - Prades le Lez: 5cm resolution images in natural colours (RGB)
 - Only 605 covers => database augmentation (env 20 000 covers and 50 0000 others)
- ▶ AlexNet:
 - Convolutional Neural Network CNN
 - Parameters adaptation to small objects
 - 5 layers
 - 40x40 sliding window over the whole image (4 pixels step)





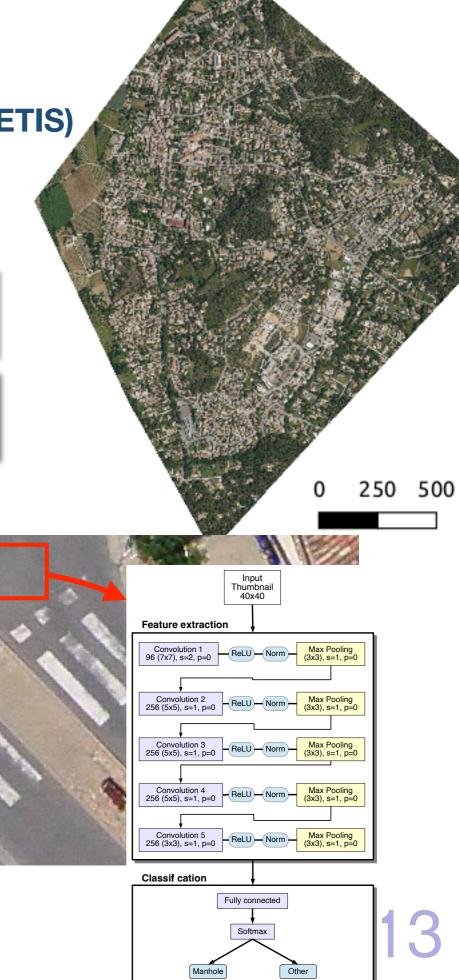









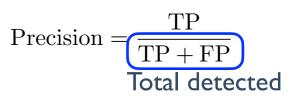




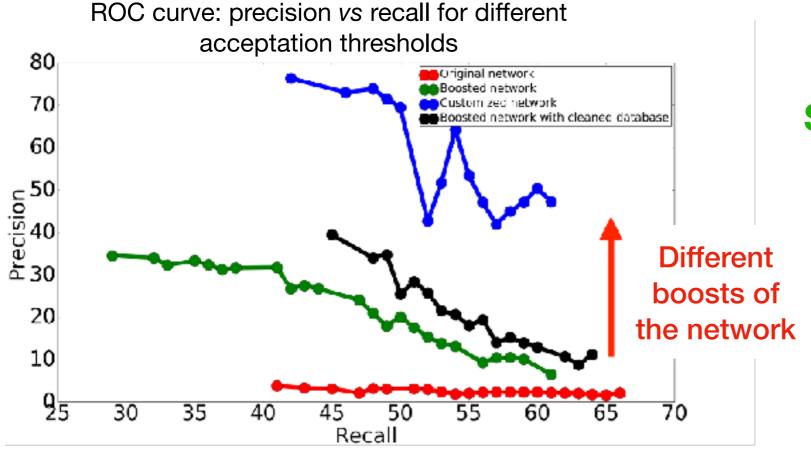
Manhole cover detection: Validation

- ▶ Gigean's image: 100 covers
- ▶ Comparison detection / truth: a=%common surface
 - ▶ True Positive (TP): a > 50 %
 - ▶ False Positive (FP): $a \le 50 \%$
 - ► False Negative (FN): non detected cover





$$Recall = \underbrace{\frac{TP}{TP + FN}}_{\text{Total true}}$$



Still lots of False Positives

- ▶ Best rate of detection with threshold of 0.26
- ► Recall = 60% Precision = 47%
- Perspective: check the presence of manhole cover on streetview



J. Pasquet et al. IEEE J.STARS, 2016 <hal-01275684>.

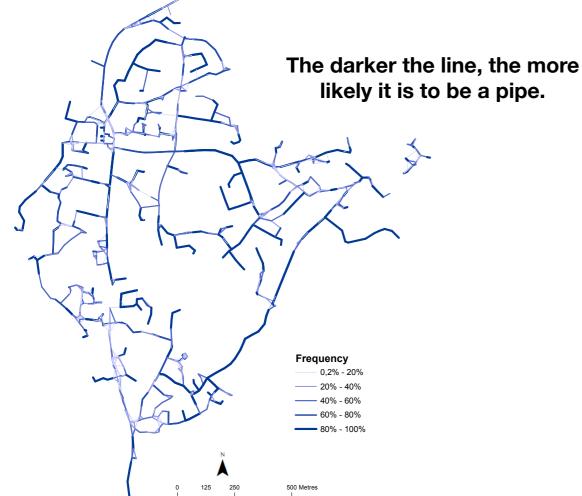
B. Commandre et al. ISPRS workshop Hanover <hal-01556762>.

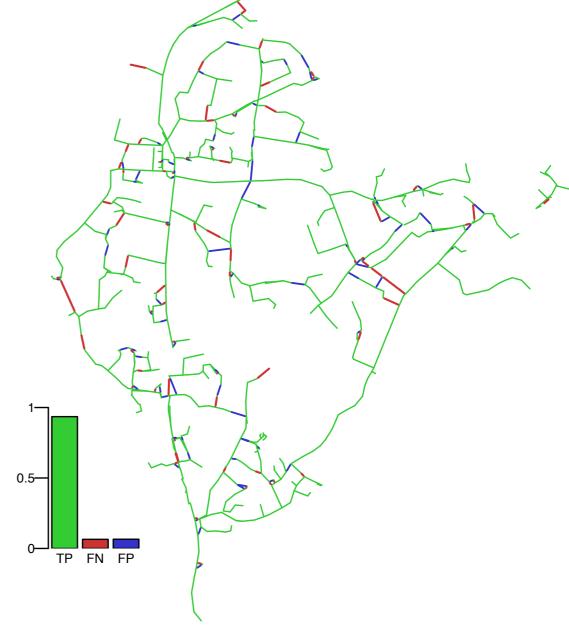
Network mapping from detected nodes

Based on "business" cost functions

- ▶ slope
- ▶ length
- angle between pipes
- + penaltys if a pipe goes out the street or through buildings

Stochastic version



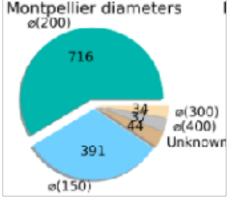


- N. Chahinian et al. CEUS, 2019 <hal-02275903>.
- B. Commandre et al., ICUD Conference on Urban Drainage, 2017.

But the pipes' characteristics are still unknown!

Pipes characteristics

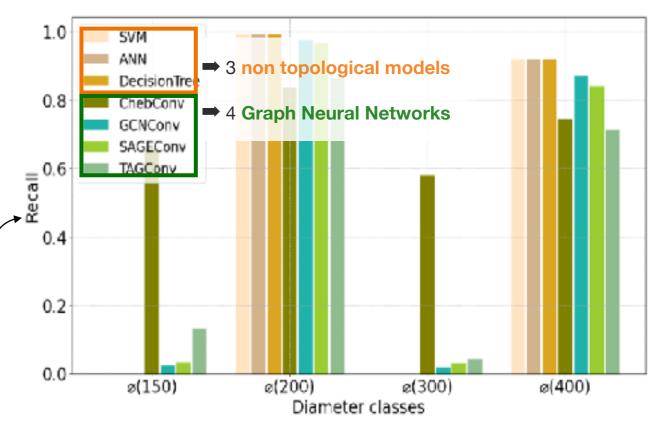
CIFRE PhD Y. Belghaddar (Berger-Levrault, UM, USMBA) "Data fusion for urban networks mapping"



Example: Prediction of missing diameters

≥3 Axes

- ▶ Implementation of a generic model for merging multi-source data
 - images, texts, tabular databases...
- Geographical data fusion
 - Use of belief theory for element matching from different maps
- Missing data completion
 - Use of Graph Neural Networks: Account for network's structure => better prediction of minority classes



Recall for each class (TP/NbClass) 30% of the database for learning, 70% for the test.

Pipes Characteristics: MeDo Project



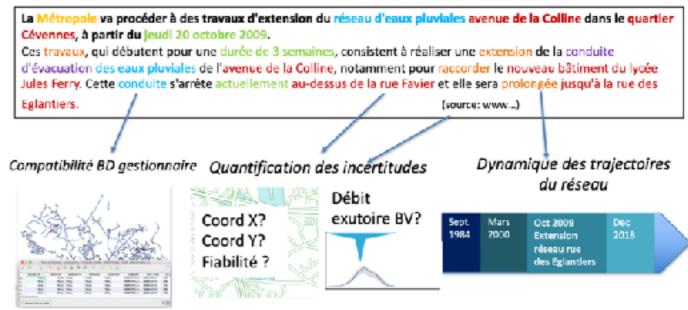
Megadata, Linked Data and Data Mining for Wastewater Networks

Objectives:

- ► Take advantage of web megadata to provide network geometry and "ancillary" data that can be used by network managers.
- Creation of a corpus relating to the history of the network
- Keep a record of breakdowns and work carried out on the network

▶ Challenges

- ► Translate unstructured textual information into quantitative data and structured knowledge of the network.
- ► Transform approximate information into uncertain knowledge.



Organisation, Type réseau, Spatial, Temporel, Travaux, Elément réseau

















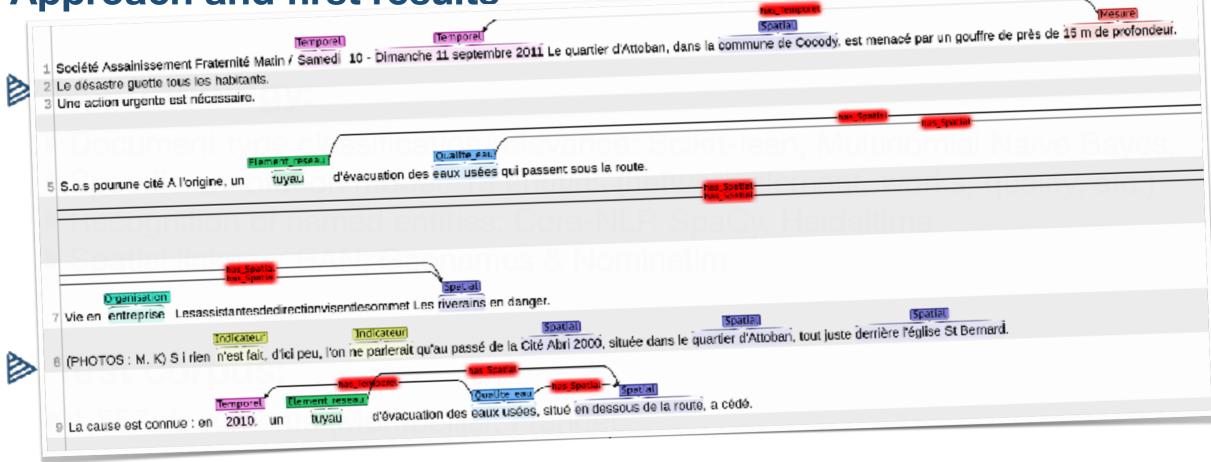






MeDo Project

Approach and first results



First results

- ► Good classification performance (F-score >0.90)
- ▶ Detects certain entities e.g. works, network elements (F-score > 0.63).
- Very little quantitative data (geometry, flow rate)



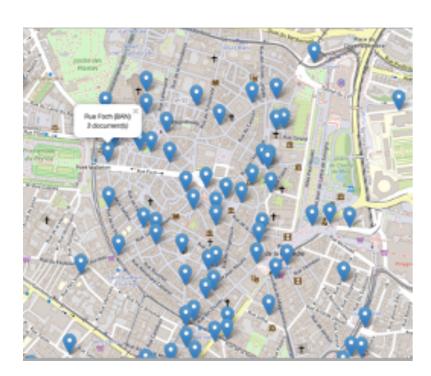
STARWARS: further work and applications in French, English and Italian

MeDo Project

Transform information into data

Dbjective: Integrate information into a geographic database

Demo on: http://webmedo.msem.univ-montp2.fr/?page_id=12



La Métropole va procéder à des travaux d'extension du réseau d'eaux pluviales avenue de la Colline dans le quartier Cévennes, à partir du jeudi 20 octobre 2009.

Ces travaux, qui débutent pour une durée de 3 semaines, consistent à réaliser une extension de la conduite d'évacuation des eaux pluviales de l'avenue de la Colline, notamment pour raccorder le nouveau bâtiment du lycée Jules Ferry. Cette conduite s'arrête actuellement au-dessus de la rue Favier et elle sera prolongée jusqu'à la rue des Eglantiers.



To be continued...

2 Projects lead par Salem Benferhat (CRIL)

ANR CROQUIS:

"Collecting, Representing, cOmpleting, merging and Querying heterogeneous and Uncertain waStewater and stormwater network data"


▶ Partners: Lens (CNRS), I3S/Inria Wimmics, HSM (IRD)

"STormwAteR and WastewAteR networkS heterogeneous data Al-driven management"

▶ Partners: Lens (CNRS, Univ. Artois), Afrique du Sud (Cape Town Univ.), Vietnam (Can Tho Univ.), Maroc (USMBA Fès), Italy (CNR Pise), Montpellier (UM, IRD)









AUTUMN SCHOOL IA2

AI and the Management of Heterogeneous Information and Data October 30 - November 03, 2023 Le Lazaret, Sète (France)

https://sites.google.com/view/autumn-school-ia/

One week left to register!