

Robotics Workshop Challenge of large working volumes in the industry 21 March 2013, 13:30 – 15:30 – Lyon – Palais des Congrès

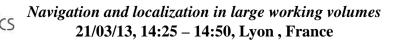
Navigation and localization in large working volumes

Professor Philippe Martinet IRCCYN Laboratory *Ecole Centrale de Nantes*

<u>Philippe.Martinet@irccyn.ec-nantes.fr</u> <u>http://www.irccyn.ec-nantes.fr/~martinet/</u>

Philippe Martinet







LVMC⁽¹⁾ Large Volume Metrology Conference & Exhibition Mercure Manchester Picadilly, 1-2 october, 2013



⁽¹⁾ LVMC started in 2005 (Manchester'11, Chester'09(10/12), Liverpool'07(08))

ERF13: Challenge of large working volumes in the industry

Philippe Martinet



Outline

Introduction

Applications Environment modeling Some potential solution

Localization

Sensor technology Global Localization Local localization

Navigation

Modeling Control Illustrations

Conclusion

Current status Future

3

Philippe Martinet





Navigation

Conclusion

Applications



Aerospace Architecture & Construction Automotive Bridge Defense Education Forensics Foundry Heavy Machinery Heritage

...



Accident Reconstruction Alignment As-Built Documentation Asset and Facility Management Building Information Modeling CAD-Based Inspection Crime Scene Analysis Dimensional Analysis First Article Inspection Incoming Inspection In-Process Inspection Large Part Inspection Machine Calibration Non-Contact Inspection



Reverse Engineering Robot Calibration Tool Building & Setup Virtual Simulation Hydro Power Law Enforcement Machine Shop Medical Systems Petrochemical Power Generation Pulp & Paper Shipbuilding Tunnel & Mining Wind Power

ERF13: Challenge of large working volumes in the industry

y Philippe ^y Martinet



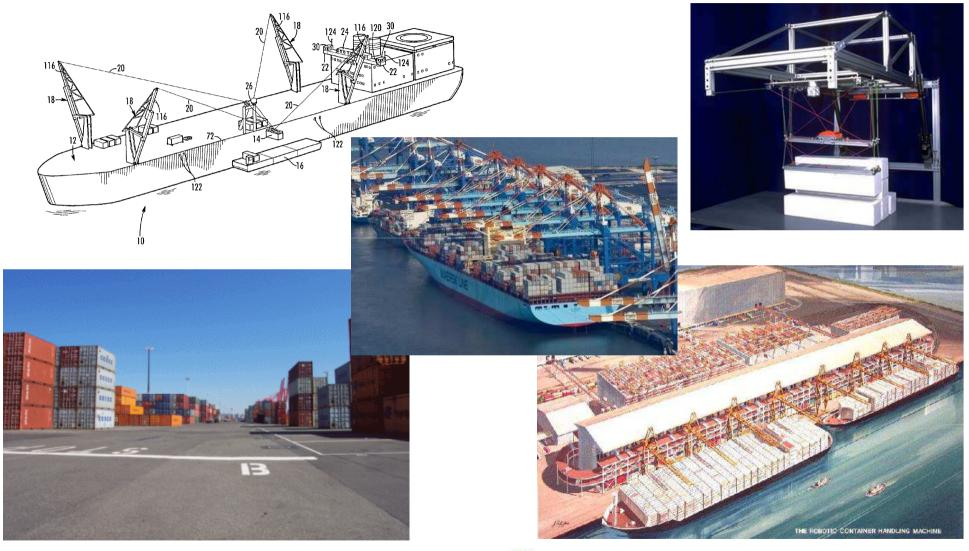
4



Navigation

Conclusion

Applications : container handling



ERF13: Challenge of large working volumes in the industry

Philippe Martinet

5






Navigation

Conclusion

Applications : constructions assembly and monitoring



IPAnema : Solar thermal plant construction



Millau viaduct

Length: 2460m, heigh : 343 m, Total Weight: 290000 tonne 5mm checking during construction using GPS Several hundred of sensors (microvibrations sensors, pressure, sensors cameras, GPS, ...) for on line monitoring

Philippe Martinet







Conclusion

Applications : deburring, painting, sanding, inspection ...











ERF13: Challenge of large working volumes in the industry

Philippe 7 Martinet





Navigation

Conclusion

Applications : wiring, wiring checking, drilling, riveting, assembling...





ERF13: Challenge of large working volumes in the industry

Philippe Martinet

8





Introduction : Environment modeling

Global 3D Model based approach

- 3D CAD model
- 3D absolute localization

Local 3D model based approach

- 3D CAD model
- 3D local localization

Unknown 3D model approach

- 3D map building (SLAM)
- 3D local localization

Unknown sensor based approach

- Sensory memory supervised building
- Sensor based localization

CAD model is consider as a reference

To fit reality, adaptation of some parameters is required

3D reconstructed model is consider as a reference

Topological representation of the environment is used as a reference Learning step can be human supervised





Navigation

Conclusion

Introduction : some potential solution

Using a specific infrastructure





ERF13: Challenge of large working volumes in the industry N

Philippe 10 Martinet







Navigation

Conclusion

Introduction : some potential solution

Using a more less light infrastructure













ERF13: Challenge of large working volumes in the industry

Guidance by

- Wire (require wire in the ground)
- Laser (require reflectors)
- Wire/Laser
- Vision

Philippe 1 Martinet

11 Robotics Forum

Navigation and localization in large working volumes 21/03/13, 14:25 – 14:50, Lyon , France

Non exhaustive



Introduction : some potential solution

Non exhaustive

Using an unknown infrastructure

- Learning the environment supervised by human (SLAM)
- Autonomous learning

- Laser
- Radar
- Vision
- -...



Outline

Introduction

Applications Environment modeling Some potential solution

Localization

Sensor technology Global Localization Local localization

Navigation

Modeling Control Illustrations

Conclusion

Current status Future

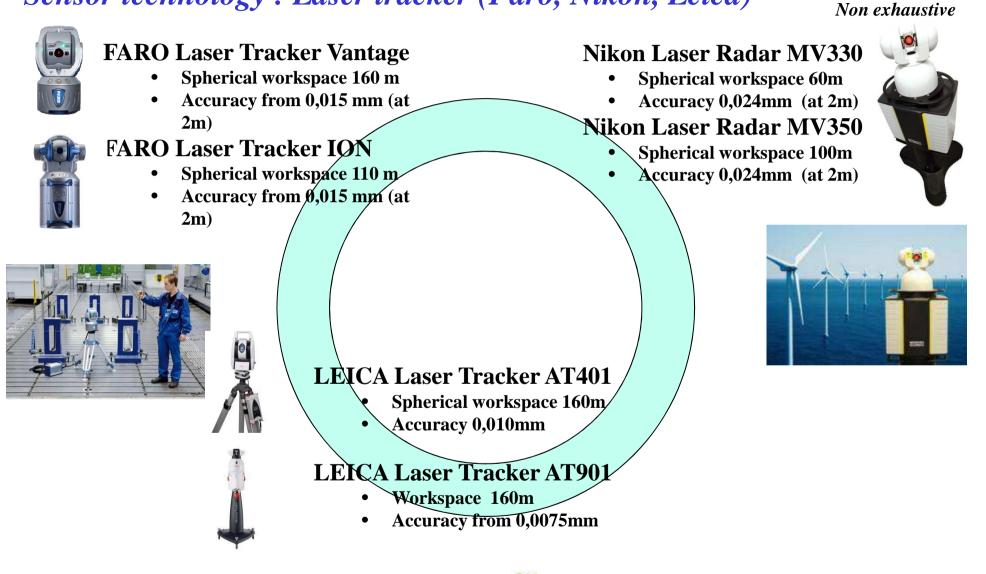
ERF13: Challenge of large working volumes in the industry

Philippe 13 Martinet





Sensor technology : Laser tracker (Faro, Nikon, Leica)



Philippe 14 Martinet

Robotics

Forum

Introduction



Navigation

Conclusion

Sensor technology: iGPS (Nikon)

Volume : 10x10m up to 40x40m

Accuracy < 200μm over monument volume



iGPS system is comparable to a GPS. GPS satellites are replaced by infrared iGPS laser transmitters that activate a measurement field as large as an entire room or facility.

iGPS features accuracies that are roughly a hundred thousand times higher than consumer GPS systems.

AGVs (tools, ...) can be equipped with iGPS receivers that are tracked by the transmitters.

To obtain accurate positioning, receivers need line of sight from minimum 2 transmitter fields. Adding more transmitters enlarges the measurement area, improves robustness by guaranteeing line of sight, and further increases measurement accuracy.

Forum

ERF13: Challenge of large working volumes in the industry Mar

Philippe 15 Martinet



Sensor technology : C-track dual camera sensor (Creaform)

Non exhaustive





Accuracy

0.057 mm

0.065 mm

0.130 mm

C-Track

380

780

1480

C-Track dual-camera sensor

The C-Track dual-camera sensor is a complete portable 3D measurement solution. C-Track dual-camera uses reflectors.

C-Track can be used to measure positions and orientations in space simultaneously and continuously, and with great precision.

This makes it possible to control displacements, drive assembly processes or measure deformations.

ERF13: Challenge of large working volumes in the industry

Vol

3.8 m³

 $7.8 \, {\rm m}^3$

14,8 m³

Philippe Martinet

16 Robotics



Global Localization: external cameras

Network of monocular cameras

- One camera observes one particular volume
- Observed volume have common part
- Calibration of the camera network is required
- Localization in the camera network frame can de done

Network of stereo cameras

- One stereo pair observes one particular volume
- Observed volume have common part
- Calibration of the network is required
- Localization in the camera network frame can de done

In case of object tracking :

The object model must be known or at least we must find a way to solve the scale factor ambiguity

The object model can be unknown.

Remarks: In case of moving objects tracking and localization, Time stamping of the image network data can be required





Local localization: embedded camera(s)

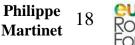
One (or more) embedded camera(s)

- One (or more) camera in the system to be localized
- One complete CAD model of the environment is available
- A graph of views can be generated
- The local localization consist to find the closest view in the graph and to compute the relative pose from it (we suppress here the global localization)

One (or more) embedded camera(s)

- One (or more) camera in the system to be localized
- One complete sensory memory of the environment is available
- A topological graph of views can be generated with the memory
- The local localization consist to find the closest view in the graph and to compute the relative pose from it (we suppress here the global localization)

Remarks: The graph can be generated automatically by using regular sampling, or can be designed with regard to the tasks to be **done.** (i.e : go to the door and open the door)



Outline

Introduction

Applications Environment modeling Some potential solution

Localization

Sensor technology Global Localization Local localization



Control

Illustrations

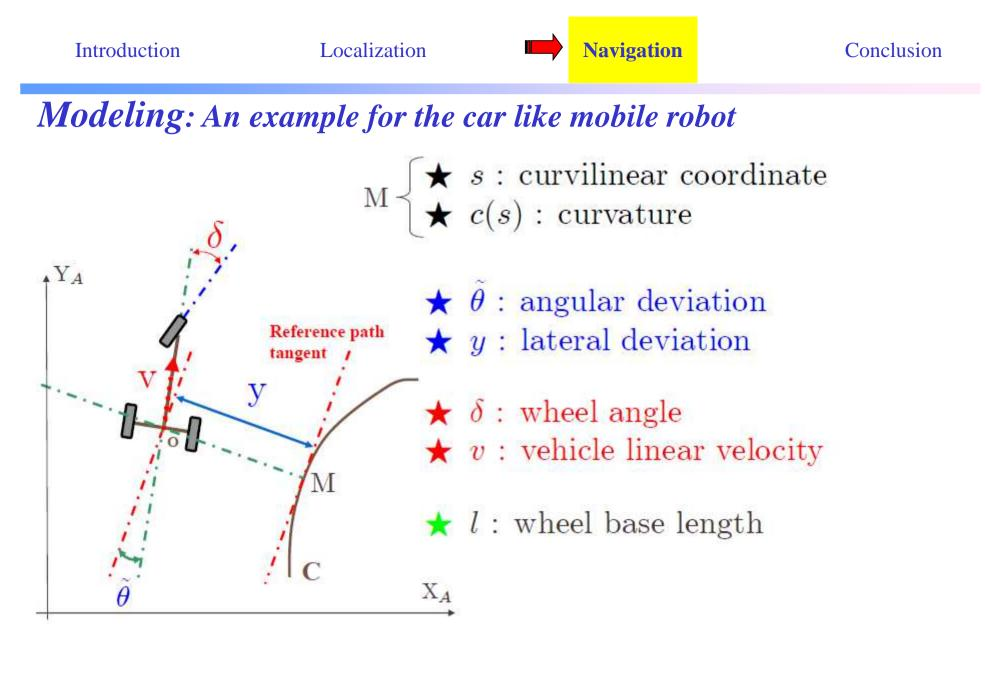
Conclusion

Current status Future

ERF13: Challenge of large working volumes in the industry

Philippe 19 Martinet



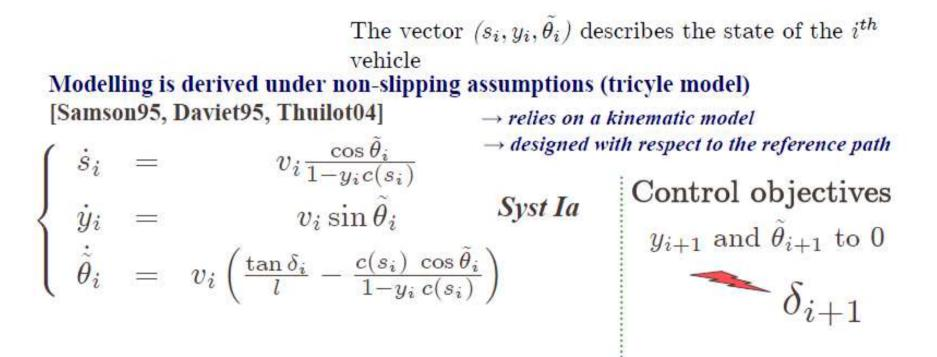


Philippe 20 Martinet

20 Robotics Forum



Control: An example for the car like mobile robot



Philippe 21 Martinet



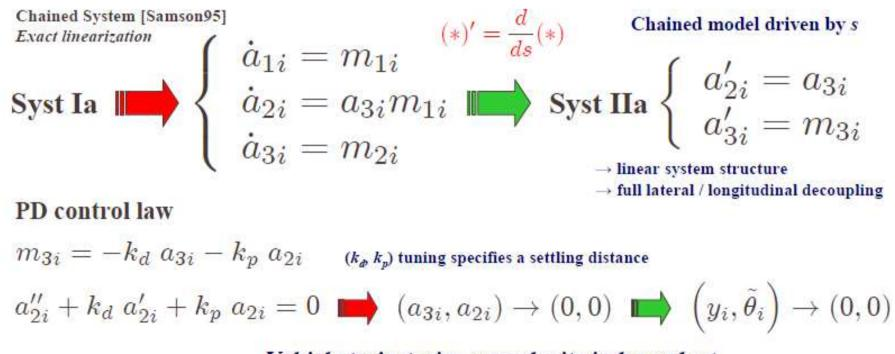


Control: An example for the car like mobile robot

[Thuilot04]

Navigation and localization in large working volumes 21/03/13, 14:25 – 14:50, Lyon, France

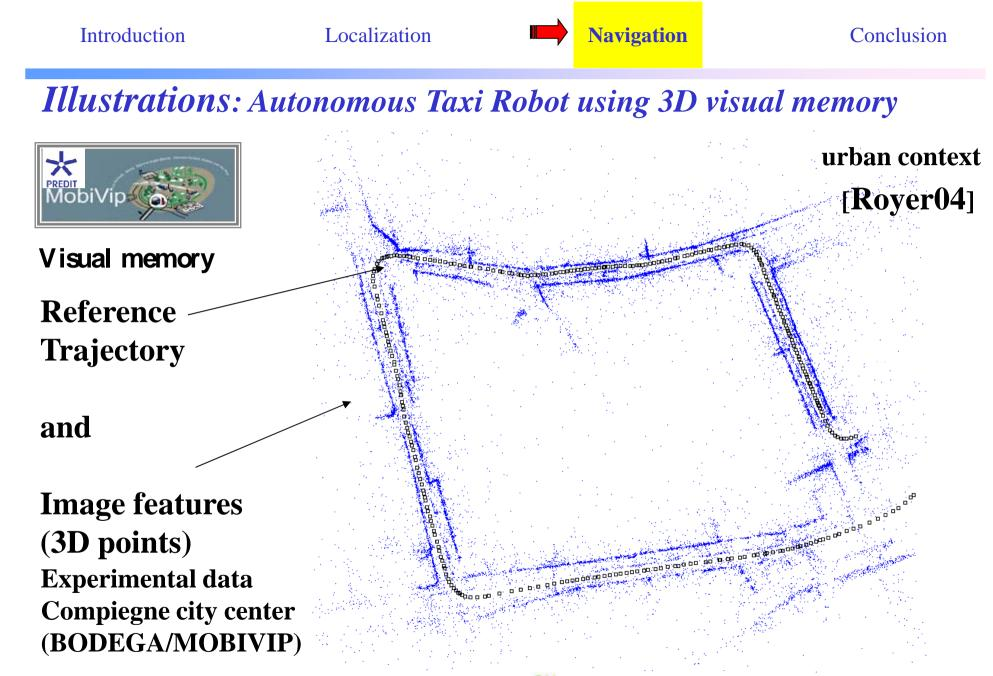
$$\begin{array}{ll} \textbf{Chained state vector} & A = (a_{1i}, a_{2i}, a_{3i})^T = \Theta(s_i, y_i, \tilde{\theta}_i) \begin{cases} \begin{array}{l} a_{1i} = s_i \\ a_{2i} = y_{1i} \\ a_{3i} = \tan \tilde{\theta}_i \left(1 - y_i \, c(s_i)\right) \end{cases} \\ \textbf{Chained Control vector} & M = (m_{1i}, m_{2i})^T = \Upsilon(v_i, \delta_i) \end{cases} \end{cases}$$



Vehicle trajectories are velocity independent

-orum

Philippe 22 ERF13: Challenge of large working volumes in the industry Martinet



ERF13: Challenge of large working volumes in the industry

Philippe 23 Martinet

Robotics

Forum



AVANZINI Pierre

Urban vehicle

PROVE

CINANCE

AN

UNDED BY T

Illustrations: Autonomous Taxi Robot using 3D visual memory

LASMEA

Clermont-Fd 2006



Navigation using vision only Clermont-Ferrand : LASMEA-GRAVIR

ERF13: Challenge of large working volumes in the industry

Philippe 24 Martinet



Navigation and localization in large working volumes 21/03/13, 14:25 – 14:50, Lyon , France

platoon using monocular

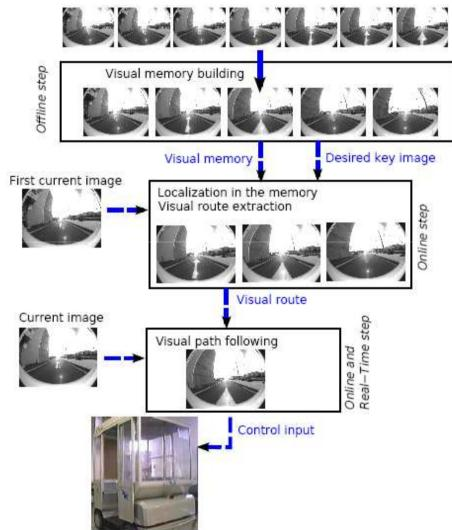
vision: scale factor estimation

CITYVIP: Clermont-Fd 2010



Illustrations: Autonomous Taxi Robot using sensory memory General framework :

- Vision based memory navigation strategy :
- 3 steps :
- 1. Visual memory building
- 2. Localization into the visual memory
- 3. Navigation into the visual memory



Philippe 25 Martinet

Robotics Forum



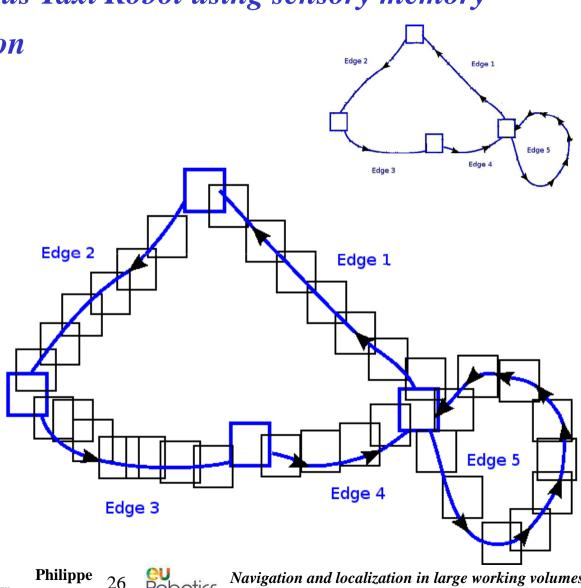
Illustrations: Autonomous Taxi Robot using sensory memory

Graph based representation

Vision based memory navigation strategy : Visual memory building

a-Topological description *b-Learning the environment c*-*Extraction of interesting* features

> Can be •Harris points •Sift features •...



Robotics

Forum



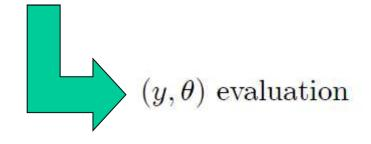
Illustrations: Autonomous Taxi Robot using sensory memory AGV using visual memory

Localization

Vision based memory navigation strategy :

Localization into the visual memory

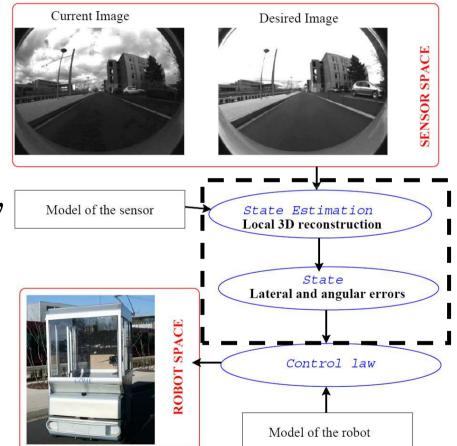
a- Global localization [ICRA08]b- Selection of key imagesc- Relative pose computation



ERF13: Challenge of large working volumes in the industry

Philippe 27 Martinet

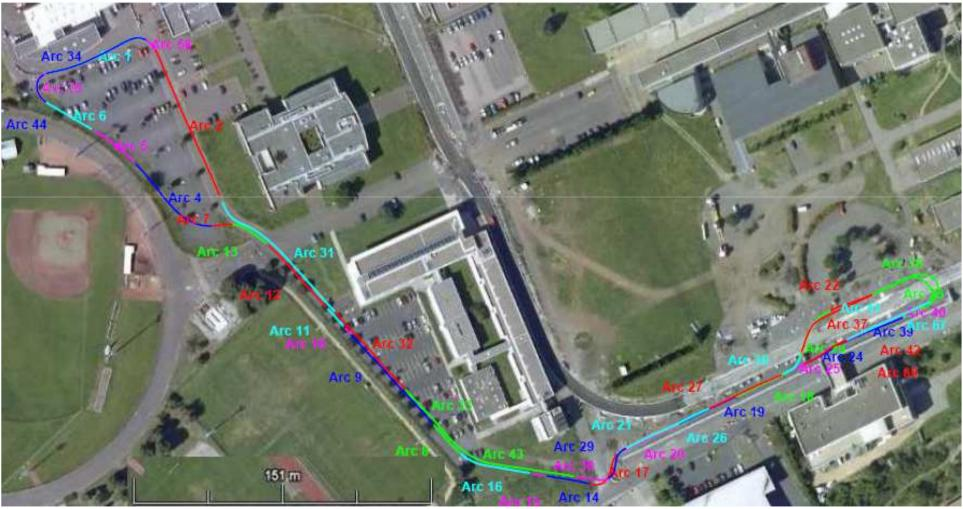






Illustrations: Autonomous Taxi Robot using sensory memory

Loop 1200 m – 35 edges Navigation 1700m (26 minutes, 1400 keys images, 54 edges) AGV using visual memory



ERF13: Challenge of large working volumes in the industry

Philippe 28 Martinet





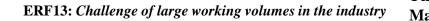
Illustrations: Autonomous Taxi Robot using sensory memory

Topological navigation using visual memory

Cityvip Clermont-Fd 2008

Using vision only

Clermont-Ferrand LASMEA-GRAVIR







Illustrations: COGIRO (Large volume parallel robot controlled by vision)

COGIRO Project -> Glant Parallel RObot Control



[IROS12]

Step 1: Study of small size Wire Driven Parallel Robot neglecting the weight of the wire from kinematics to dynamics [IROS11]

Step 2: Developing new models for weighted wire parallel robot

Step 3: Developing new control strategy for large size wire driven robot







Illustrations: COGIRO (Large volume parallel robot controlled by

vision)


15 m x 11 m x 6 m (L x l x h)











Philippe 31 Martinet









Vision-Based Control of the CoGiRo prototype Using a Multiple-Camera Setup





Outline

Introduction

Applications Environment modeling Some potential solution

Localization

Sensor technology Global Localization Local localization

Navigation

Modeling Control Illustrations

> Conclusion Current status Future

ERF13: Challenge of large working volumes in the industry

Philippe 33 Martinet

Robotics Forum

Current status:

- Many new products in terms of 3D points/3D pose estimation
- It is possible to work in 3D with 3D Pose (6D) Estimation/tracking in the loop
- It is possible using specific camera to estimate both pose and velocities (12D)
- Sensor networks enlarge the workspace

Future

- New version of Kinect should be able to improve the offer
- Development of sensor network should be done including time stamping and auto calibration abilities
- Generalization on the use of 12D for dynamic control application
- Data fusion between exteroceptive and proprioceptive sensors will allow to reach robustness
- Sensor based control approach must be commonly used







http://www.irccyn.ec-nantes.fr/~martinet



Philippe.Martinet@irccyn.ec-nantes.fr

Philippe 35 Martinet

